

MESF CYBER JOURNAL OF EARTH SCIENCE, Volume 3, pp 22-41, 2005 http://www.meseisforum.net

# Historical Seismicity of the Stable Continental Regions (SCRs) In the Arabian Plate (Preliminary Study)

Emad A. M. Al-Heety

Anbar University, P.O. Box (55), Ramadi, Iraq <u>alheety@hotmail.com</u>

## **ABSTRACT**

Historical earthquakes catalog which were felt in the Stable Continental Regions (SCRs) of the Arabian plate for the period (600 to 1900 A.D.) was compiled. The spatial distribution of these earthquakes appears as clusters of events in the northern parts and absence of events in the other parts. This may be attributed to concentration of the population centers in the northern parts relative to other parts and / or to that the seismicity level is very low. These events have a shallow focal

depths. This is a characteristic feature of the SCRs. The cumulative strain release curve exhibits two periods of high seismicity separated by low seismicity period. There is a relative quite period extends from (1194 to 1900). The b-value in magnitude relationship was low and this low value is a characteristics feature of the SCRs earthquakes.

#### Introduction

Until now, plate interiors are known to experience rare, large earthquakes; for the continents such events control the seismic hazard of a significant fraction of the world's population. Earthquake that occur far from plate boundaries are known intraplate earthquakes. Plate tectonics does not emphasize earthquakes far from plate boundaries mainly because their globally averaged energy release is almost negligible compared to that from earthquakes associated with plate boundaries.

A comprehensive study of intraplate earthquakes found that the globally averaged seismic moment release for intraplate earthquakes is about (10 dyne cm) per year (Johnston and Kanter, 1990). Comparatively, this is about (0.5 %) of the global average.

Intraplate earthquakes occur in plates that are characterized by very low strain rates (Johnston, 1989; Johnston et al., 1994). Although their potential for widespread destruction is large, intraplate earthquakes have longer return periods compared to their plate boundary counterpart. Because of this long recurrence time, major earthquakes may occur in areas that have been historically seismically inactive.

To understand where intraplate earthquakes might occur, it is necessary to have an idea about the mechanism that causes them.

Primarily because of rarity of intraplate earthquakes and a general absence of accompanying surface ruptures, their mechanisms are not well understood. Gangopaldhyay and Talwani (2003) reviewed models that have been proposed to explain intraplate earthquakes. They found that intraplate seismicity occurs in the vicinity of "stress concentrators" within pre–existing zones of weakness. These stress concentrators are structures where plate tectonic stress can cause a localized build–up of stresses and ultimately, earthquakes. These include intersecting faults, buried plutons and rift pillows.

Because of our study area represents continental region, we use term Stable Continental Regions (SCRs) to refer to them as intraplate regions. Stable Continental Regions (SCRs) are defined as "regions of continental crust that have not experienced any major tectonism, magmatism, basement metamorphism or an orogenic intrusion since the early cretaceous, and no rifting or major extension or transtension since Paleogene" (EPRI, 1994).

The objective of this study is to compile a historical earthquakes catalog for SCRs of the Arabian plate and to analyze the continental historical Seismicity of the plate.

## Historical Earthquakes Catalog

The Arabian region and the Middle East have good documented historical data back to some (4000 years). Boundaries of the SCRs of Arabian plate are directly extracted from the EPRI (1994) maps. A historical catalog of the felt events in SCRs of the Arabian plate for the

period from (600 to 1900) was compiled. The earthquakes that

occurred or felt at the Arabian plate were reported in different regional and global catalogs. These catalogs are sources for the database of our catalog. The source catalogs are the catalog of Alsinawi (1988), the EPRI earthquake data sheets (EPRI, 1994), the catalog of shallow intraplate earthquakes

(Triep and Sykes, 1996), the Earthquake of Database of the Arabian Peninsula (Seismic Studies Center–King Saud University, 1999) and the updated global earthquake catalog for Stable Continental Regions (Schulte and Mooney, 2004).

According to Schulte and Mooney (2005), and in an attempt to remove events that are in fact related to plate boundary deformation, events within (200 km) of plate boundaries, as well as, event within (40 km) of the SCR–ACR (Active Continental Regions; Regions of continental crust that do not satisfy the definition above) boundaries were removed from the database. We also excluded the events that were felt at the SCRs regions and the surroundings regions at the same time because these events may be occurred out of the SCRs and were felt here.

We appreciated the approximate locations for the events that were felt at the known cities (e.g., Baghdad, Wasite,....ect). We considered the geographical locations of these cities representative of the approximate epicentral locations of the events.

Some of source catalogs (e.g., Alsinawi, 1988) used to compile our catalog, contain detailed information about the damage experienced. This offered possibility of giving a rough intensity estimate at the approximate locations affected by the seismic events. Alsinawi (1988) used the methodology given by Poirier and Taher (1980).

If no magnitude estimate was available, nor aerial intensity data, a cutoff maximum intensity of (VII) on the Modified Mercalli scale (orconversions to it) was used. This minimum size cutoff is necessarily approximate because of the multiple magnitude scale in use, their non-uniform application, and differing interpretations of data on historical events.

A uniform magnitude scale, the moment magnitude  $(M_w)$  was applied through the catalog according to the following steps:

- 1. For events with reported estimated (M<sub>w</sub>) magnitude that value is preserved.
- 2. For events with estimated epicentral intensity (I<sub>o</sub>), (M<sub>s</sub>) is calculated using the standard Gutenberg and Richter equation (Gutenberg and Richter, 1956)

$$M_s = 1 + 2/3 I_o \tag{1}$$

3. The hierarchical scheme developed by Tanner and Shepherd (1997) to assign  $(M_w)$  values to most earthquakes in the catalog is used:

(+M<sub>w</sub>) calculated from (M<sub>s</sub>), (M<sub>w</sub>  $\approx$  M<sub>s</sub>) where (M<sub>s</sub>) has been reliably determined for (M<sub>s</sub> > 6.6) and for (M<sub>s</sub>  $\leq$  6.6), we use the following equation

$$M_w = 2/3 M_s + 2.34 \tag{2}$$

 $(+M_w)$  calculated from mb through a two-step process of first converting  $(m_b)$  to  $(M_s)$  using the equation

$$M_s = 1.74 \ m_b - 3.95 \tag{3}$$

then; using one of the relationships given above.

The focal depths of the events were estimated using an empirical

relationship given by Shebalin (1961):

$$I = 1.5 M - 3.5 \log h + 3.0 \tag{4}$$

The estimated focal depths range from about (5 to 35 km), i.e., earthquakes of the SCRs of the Arabian plate have shallow focal depths and occur in the crust. This is a characteristic feature of the SCRs seismicity.

Though earthquakes of our catalog have not enough accuracy in their occurrence time, epicentral locations, intensity and magnitudes, they remain important for the purposes of seismicity, seismotectonic and seismic hazard studies. The current catalog contains events within SCRs of the Arabian plate from (600 to 1900 A.D.) Table (1).

# Spatial Distribution of SCRs Seismicity

The spatial pattern of SCRs earthquakes is usually a series of clusters, although linear patterns have often been delineated within these clusters. For example, on a large scale, the seismicity in New Madrid zone appears to be clustered but within the zone, there is an obvious NE alignment along the Reelfoot rift zone (Talwani, 1989).

To study the spatial distribution of the historical SCRs earthquakes, we appreciated the approximate locations for the events that were felt at the known cities and we excluded the events that were felt at regions or countries such as at Iraq, Syria, ...etc., because an acceptable determination of their location is impossible.

Figure (1) shows the approximate locations of the historical SCRs earthquakes in the Arabian plate. The accuracy of locations of these

earthquakes my be of the order of a few tens of kilometers or more.

There are clusters of SCRs events in the northern parts of the plate and absence of the events in the other parts of the plate. This may be

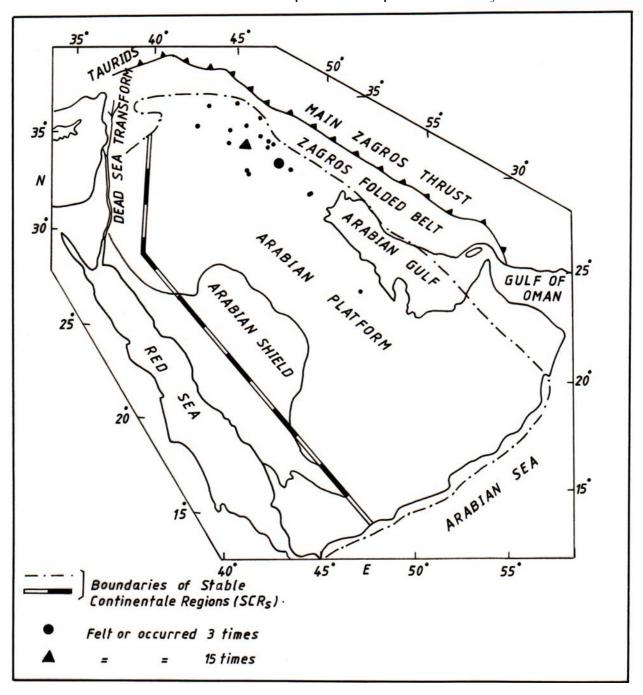


Figure (1) Spatial Distribution of SCRs Seismicity in the Arabian Plate.

Table (1):Historical Earthquake Catalog of the SCRs Regions in the Arabian Plate .

Date	Lat. (N°)	Long. (E°)	Region	Intensity	Depth (km)	M <sub>w</sub>
0658	30.50	47.80				5.5
0678	33.62	43.50	Dijiah &Tharthar	VII–VIII	25.95	6.3
0749	35.46	42.60	Al-Hadr	IX-X	15.33	7.1
0849	33.30	44.40	Baghdad	VIII	22.75	6.5
0859	33.30	44.40	Baghdad	VIII	22.75	6.5
0871	32.20	46.30	Wasit	VII	26.82	6.0
0872	32.20	46.30	Wasit	VIII-IX	19.95	6.7
0872	34.11	43.79	Sammrra	VII–VII	25.95	6.3
0873	30.45	47.70	Basra	IX	19.30	7.0
0880	33.30	44.40	Baghdad	VII	26.82	6.0
08810929	33.30	44.40	Baghdad	VII		
090207	33.30	44.40	Baghdad	IX	19.30	7.0
097309	32.20	46.30	Wasit	VII–VIII	08.76	5.2
09771017	33.30	44.40	Baghdad	VII		
10581208	34.30	44.70				5.6
1115	31.87	44.41	Kufa	IX-X	15.33	7.1
111705	33.30	44.40	Baghdad	VII	26.82	6.0
11300228	33.60	45.70				6.1
11350725	33.30	44.40	Baghdad	VII	26.82	6.0
1150	33.30	44.40	Baghdad	VII–VIII	25.95	6.3
1155	33.30	44.40	Baghdad	VI	34.90	5.6
11780330	33.30	44.40	Baghdad	VII–VIII	25.95	6.3
119403	32.00	44.30				4.7

1430	32.20	46.40				5.5
1457	31.90	46.90				5.7
1641	33.30	44.40	Baghdad	VI–VII	30.59	5.8
1680	34.50	41.80	Rawa	VI	34.90	5.6
1702	33.30	44.40	Baghdad	VII		
1769	33.30	44.40	Baghdad	VII	26.82	6.0
17860728	30.50	47.80				5.5
1827	33.20	46.10				4.8
1832	25.40	49.60				5.5
1862	35.45	44.40	Kirkuk	VII–VIII	25.95	6.3
18641207	33.30	45.90				5.9
1865	33.39	45.94	Jassan	VII	26.82	6.0
1867	33.83	45.50	Mandali	VII		
1873	33.30	44.40	Baghdad			5.6

attributed to concentration of the population centers in the northern parts relative to other parts and / or to that seismicity rate is very low.

# Temporal Distribution of the SCRs Seismicity

Through study of the temporal distribution of seismicity within the intraplate setting of the southeast United States, it has been found that seismicity is temporally stationary (Talwani, 1989). However, large temporal changes of small to moderate magnitude seismicity are often observed in areas with intraplate seismicity (e.g., Sykes, 1978). This also been observed in less seismically active areas in Norway (Large Oslo earthquake in 1904, see e.g. Bungum et al., 1986, and Meloy sequence

Bungum et al., 1982). In such cases, seismic monitoring over only a few years will not give a true indication of the seismic potential within an area.

Figure (2) shows the temporal distribution of the historical SCRs earthquakes. It was found that in general, the seismicity is temporally stationary except in some periods, the seismicity rate (number of events) increased. To study the temporal distribution of the SCRs seismicity, we determined the Following:

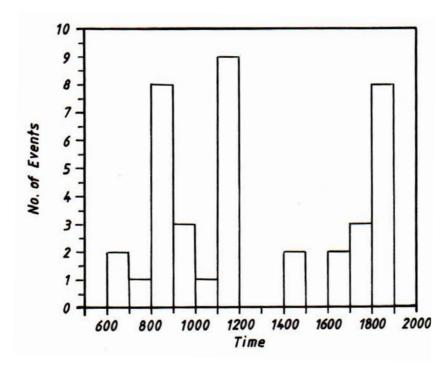


Figure (2) Temporal Distribution of the SCRs Seismicity in the Arabian Plate.

### I. Frequency-Magnitude Relationship

The frequency–magnitude distribution of the earthquake is well expressed by the Gutenberg–Richter relation (Richter, 1958)

$$Log N = a - b M \tag{5}$$

Where (N) is the number of earthquakes with magnitude (M) and more and (a) and (b) are constants for a region. The constant (b), known as *b*–value, is the slope of the log–linear relation. Agrawal (1991) states 28

that tectonic earthquakes are characterized by the b-value from (0.5 to 1.5) and are more frequently around 1.0 for seismically active regions. Studies of Mogi (1963) and Scholz (1968) reveal that the b-value depends on the percentage of existing stress to the final breaking stress within the faults.

Fitting equation (5) to the historical events of the SCRs regions in the Arabian plate by using the graphical approach give (a) and (b) as (3.93) and (0.47), respectively (Figure 3). The low b-value is a characteristic feature of the intraplate environment (Talwani, 1989). The regions with lower value of (b) are probably the regions under higher applied shear stress after the main shock, whereas the regions with higher value of (b) are the area that experienced the slip (Enescu and Ito, 2002).

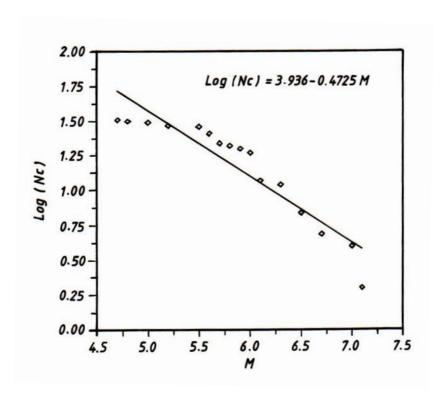


Figure (3) Frequency–Magnitude Relationship.

was calculated using the following equation (Gutenberg and Richter, 1956)

$$Log E = 11.8 + 1.5 M$$
 (6)

The graph clearly exhibits periods with low and high seismicity (increase or decrease in number of events and / or increase or decrease in the magnitude). There are two high seismicity periods stated in (859) an

(1117), respectively. These high seismicity periods were separated by period of low seismicity as shown in Figure (4). The Arabian plate appears relatively quite region for the period from (1194 until 1900).

This period may appear hiatus in seismic activity or in documentation. The average annual release is corresponding to an earthquake of magnitude (6.2).

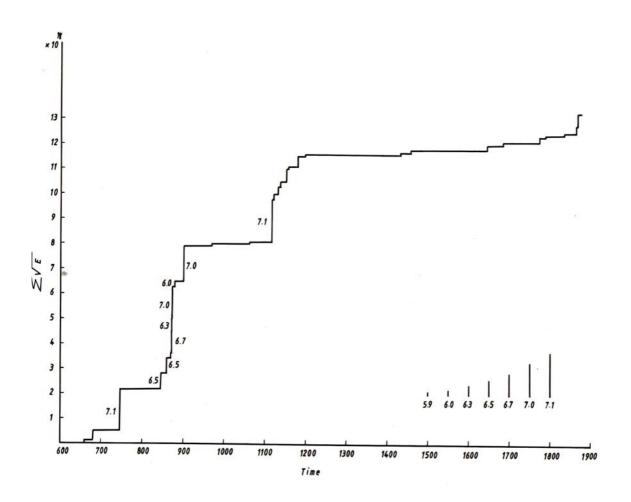


Figure (4) Cumulative Seismic Strain Release.

# Discussion and Conclusions

The first objective for this study has been to compile historical

catalog for the felt events in the SCRs of the Arabian plate. The second objective has been to analyze the historical seismicity of SCRs. We used several source catalogs as a database for our catalog. Some of source catalogs (e.g., the catalog of Triep and Sykes, 1996; the Catalog of

Schulte and Mooney, 2004) contain information about the epicentral location and magnitude ( $M_w$ ) for some events. Other source catalog (Alsinawi, 1988) contains detailed information about damage experienced. This offered possibility of giving a rough intensity estimate. If no magnitude estimate was available, nor areal intensity data, a cutoff

intensity of (VII) on the Modified Mercalli scale (or conversions to it) was used.

Some of source catalogs contain information about the epicentral location (Lat.; Long.) for some events. Other source catalog reported the cities and countries affected by the events (e.g., Baghdad, Wasite, Iraq, ...etc.). In such cases, we considered the geographical coordinates of the cities affected by events, represent the approximate epicentral locations for those events. Though, these epicentral locations have not enough accuracy, they remain important for purposes of the seismicity and seismotectonic studies.

The estimated focal depths of the events indicate that events have shallow depths. SCRs seismicity is characterized by a shallow focal depths and deep focus is not commonly observed in SCR seismicity

(Rjendran and Rajendran, 1999). Talwani (1989) found that with few exceptions most of intraplate earthquakes occur in the upper crust, at

depths usually shallower than about (15 km). There are however a few locations where events have been observed at greater depths.

In our study, the b-value was low. The b-value for SCRs tend to be lower than those for plate boundary events, which are usually around (1).

One possible explanation for this observation is that within the plate the rock are not as intensively fractured (Talwani, 1989). Shaik and Srivastava, 2003) said that b-value depends on the mechanical heterogeneity of the rock mass and increases with the increase in heterogeneity (intensive fractured rocks). Thus there tend to be fewer smaller events relative to larger events (low b-value) than would be the case in a plate boundary where because of greater abundance of fractures,

there would be a larger ratio of smaller events to larger events (large b-values).

Our study led to the following conclusions:

1. A historical catalog for the felt events in the SCRs regions in the Arabian plate for the period from (600 to 1900 A.D.) was compiled.

- 2. The spatial distribution of SCRs seismicity shows cluster of events in the northern parts of the Arabian plate and absence of that in other parts. This may be attributed to concentration of the population centers in the northern parts (e.g., Baghdad, Wasite) relative to the other parts and / or to that the seismicity rate is very low.
- 3. The cumulative strain release curve exhibits two seismically active periods separated by period of low seismicity. There is a relative quite period extends from (1194 to 1900). The average annual release corresponding to an earthquake of magnitude (6.2)
- 4. The b-value in frequency-magnitude relationship for the studied area was (0.47). This low b-value is a characteristic feature for SCRs earthquakes.
- 5. The focal depths of the SCRs earthquakes range from about (5 to 35 km). The Shallow focal depths is a remarkable feature for SCRs seismicity.

# References

- Agrawal, P. N., (1991) Engineering Seismology, (New Delhi:
   Oxford & IBH Publishing Co. Pvt. Ltd.
- Alsinawi, S. A., (**1988**) Historical Seismicity of the Arab Countries, Proceedings of the Third Arab Symposium on Earthquake Seismology, March 1986, Riyadh, pp. (**9–33**).
  - Bath, M., (1973) Introduction to Seismology, Brikbanser Verlag Basel and Stuttgart, 391p.

- Bungum, H., Vaage, S., and Husebye, E. S., (1982) The Meloy Earthquake Sequence, Northern Norway: Source Parameter and their Scaling Relations. Bull. Seism. Soc. Amer., Vol. 72.
- Bungum, H., Havskov, J., Hokland, B., and Newmark, R., (1986) Contemporary Seismicity of Northwest Europe. Annales Geophysicae, Vol. 44, pp. (567–576).
  - Electric Power Research Institute (EPRI), (1994) Johnston, A.C.,
     Coppersmith, K. J., Kanter, L. R., and Cornell, C.A., The
     Earthquakes of Stable Continental Regions, Vol.(1–5), Edited
     by J. F. Scgneider, Palo Alto, California.
- Enescu, B., and Ito, K., (2002) Spatial Analysis of the Frequency—Magnitude Distribution and decay Rate of Aftershock Activity of the 2000 western Tottori Earthquake. Earth Planet Space, Vol. 54, pp. (847–859).
- Gangopadhyay, A., and Talwani, P., (2003) Symptomatic Features
   of Intraplate Earthquakes. Seis. Res. Lett., Vol. 74, pp. (863–883).
- Gutenberg, B., and Richter, C., (1956) Earthquake Magnitude,
   Intensity, Energy and Acceleration. Bull. Seism. Soc. Amer., Vol. 32, pp. (163–191).
  - Johnston, A. C. (1989) The Seismicity of "Stable Continental Interiors". Proceedings of the NATO Advanced Research Workshop on Causes and Effects of Earthquakes at Passive Margins and in Areas of Postglacial Rebound on both Sides

- of the North Atlantic, Vordingborg, Denmark, (9–13) May 1988, pp. (299–327).
- Johnston, A. C., and Kanter, L. R. (1990) Earthquakes in Stable
   Continental Crust. Sci. Amer., Vol. 262, pp. (68–75).
- Johnston, A. C., Coppersmith, K. J., Kanter, L. R., and Cornell, C. A. (1994) The Earthquakes of Stable Continental Regions: Assessment of Large Earthquake Potential. EPRI Rep. TR–102261, Edt. J. E. Schneider, Palo Alto, CA: Elect. Power Res. Inst., 309p.
  - Mogi, k., (1963) Some Discussions on Aftershocks, Foreshocks and earthquake Swarms, the Fracture of a Semi Infinite Body Caused by an Inner Stress Origin and its Relation to the Earthquake Phenomena. Bull. Earthquake Res. Inst., Vol. 41, pp. (615–658)
- Poirier, J. P. and Taher, M. A. (1980) Historical Seismicity in the Near and Middle East, North Africa, and Spain from Arabic Documents, (VII<sup>th</sup>–XVIII<sup>th</sup> Century). Bull. Seism. Soc. Amer., Vol. 70, pp. (2185–201). Richter, C., (1958) Elementary Seismology (San Francisco, California: W. H. Freeman & Co. Inc.).
- Rajendran, K., and Rajendran, C. P., (1999) Seismogenesis in the
   Stable Continental Interiors: An Appraisal Based on two Examples
   from India. Tectonophysics, Vol. 305, pp. (355–370).
  - Scholz, C. (1968) Microfracturing and the Inelastic Deformation of Rock in Compression. J. Geophysics Res., Vol. 3, pp. (1417–1432).

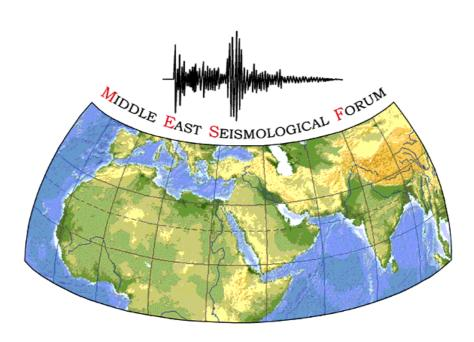
Schulte, S. M. and Mooney, W. D., (2004) An Updated Earthquake Catalog for Stable Continental Regions. <a href="http://earthquake.usgs.gov/scitech/scr\_catalog">http://earthquake.usgs.gov/scitech/scr\_catalog</a>

- Schulte, S. M., and Mooney, W. D., (2005) An Updated Global Earthquake Catalog for Stable Continental Regions: Reassessing the Correlation with Ancient Rifts. Geophys. J. Inter., Vol. 161, pp. (707–721).
  - Seismic Studies Center–King Saud University (1999)
     earthquake Database of the Arabian Peninsula. Scientific Issue
     Series (1).
- Shaik, M., and Srivastava, S. (2003) Statistical Parameters of Bhuj Earthquake Sequence of January 26<sup>th</sup>, 2001. Earth Planets Sci., Vol. 112, pp. (397–400).
- Shebalin, N. V., (1961) Intensity, Magnitude, Depth of Focus of earthquake: In Barosh, P.J., (19690 Editor, Geol. Sur. Bull.1279, U.S. Atomic Energy Commission 93p.
- Sykes, L. R., (1978) Intraplate Seismicity, Reactivation, of Preexisting Zones of Weakness, Alkaline Magmatism, and other Tectonism Posdating Continental Fragmentation. Rev. Geophys.
   Space Phys., Vol. 16, pp. (621–688).
- Talwani, P., (1989) Characteristic Features of Intraplate
   Earthquakes and the Models Proposed to Explain them.,
   Proceeding of

the NATO Advanced Research Workshop on Causes and Effects of Earthquakes at Passive Margins and in Areas of Postglacial Rebound on both Sides of the North Atlantic, Vordingborg, Denmark, (9–13) May, 1988, pp. (563–579).

– Triep, E. G., and Sykes, L. R., (1996) Catalog of A Shallow Intracontinental Earthquakes.

http://Ideo.columbia.edu/seismology/triep/intra.exp.



http://www.meseisforum.net

41

=